eeeskoese

02/03/2003 02:08PM

SANGAMON COUNTY ILLINOIS

\$32.00 7 PATTY

NARY ANN LAMM SANGAMON COUNTY RECORDER

This Space for Recorder of Deeds

Ordinance No. 03-02

AN ORDINANCE ANNEXING CERTAIN LAND TO THE VILLAGE OF CHATHAM, ILLINOIS

WHEREAS, on January ///, 2003, the Village of Chatham approved an annexation agreement with JANICE C. GERMANN ("Owner"); the annexation agreement included a Petition for Annexation pursuant to Section 7-1-8 of the Illinois Municipal Code filed by the Owner;

WHEREAS, the property sought to be annexed (the "Property") is legally described and depicted on a plat attached hereto as Exhibit A;

WHEREAS, the Owner intends to split the Property into two parcels, Parcel 1 and Parcel

2, as described on Exhibit B hereto;

WHEREAS, the Petition for Annexation states that the Petitioner comprises all of the owners of record of the land sought to be annexed and that no electors reside on the Property;

WHEREAS, pursuant to the Annexation Agreement and in accordance with the Village Zoning Ordinance the Property will automatically be zoned P-1;

NOW, THEREFORE, BE IT ORDAINED BY THE PRESIDENT AND BOARD OF TRUSTEES OF THE VILLAGE OF CHATHAM, AS FOLLOWS:

SECTION 1: The Property legally described in Exhibit A hereto is hereby annexed to the Village of Chatham and zoned P-1.

SECTION 2: This Ordinance is effective on its passage and approval as required by law.

SECTION 3: This annexation is subject to the terms and conditions of the Annexation Agreement.

SECTION 4: The Village Clerk shall forthwith cause this Ordinance to be recorded with the Recorder of Deeds of Sangamon County and with the County Clerk of Sangamon County, and shall send a copy by registered mail to the post office branch serving the territory.

PASSED this $\cancel{14}$ day of January 2003.

VILLAGE PRESIDENT

ATTEST: Clerk

AYES: 6	HERE, MCDOAMS, BOYLE, MCCARTHY, MCGRATH, DIERKING
NAYS: O	
PASSED:	1-14-03
APPROVED:	1-14-03
ABSENT:	·

Return to Village of Chatham 116 E Mulberry Chatham IL 62629

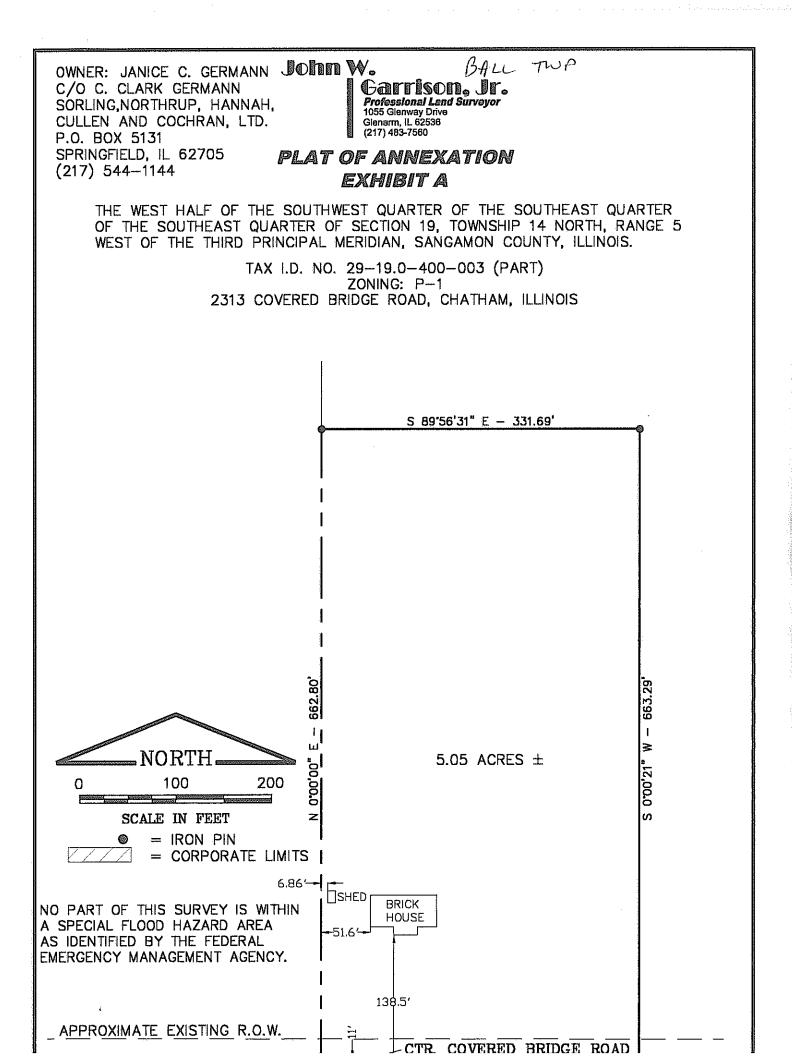


EXHIBIT B

PETITION FOR ANNEXATION

JANICE C. GERMANN ("Petitioner"), being duly sworn on oath, hereby petitions the Village of Chatham, Illinois, pursuant to Section 7-1-8 of the Illinois Municipal Code, to annex within its corporate limits certain real estate, the legal description of which is contained on a plat of annexation attached hereto as Exhibit 1. Petitioner hereby states as follows:

1. The above-described territory is contiguous to the Village of Chatham.


2. The above-described territory is not within the corporate limits of any other municipality.

3. The Petitioner is the sole owner of record of the property, and there are no electors residing therein.

4. This Petition is subject to an Annexation Agreement executed by Petitioner of even date herewith.

WHEREFORE, Petitioner hereby requests that the above-described real estate be annexed to the Village of Chatham, Sangamon County, Illinois.

Cenice C- Germann CE C. GERMANN



STATE OF ILLINOIS)) SS COUNTY OF SANGAMON)

VERIFICATION


JANICE C. GERMANN, being duly sworn on her oath, deposes and states that she has reviewed the foregoing Petition for Annexation, and the statements therein made are true and correct.


Anice C. Germann

Subscribed and sworn to before me this 14 day of January 2003.

Kazen R. Pott Notary Public

OFFICIAL SEAL KAREN R. POFF NOTARY PUBLIC, STATE OF ILLINOIS MY COMMISSION EXPINES 4-4-2005





GERMANN MINOR SUBDIVISION

Received and the conservation of the second

ORDINANCE CERTIFICATE

STATE OF ILLINOIS)) SS. COUNTY OF SANGAMON)

I, the undersigned, do hereby certify that I am the duly qualified and acting Village Clerk of the Village of Chatham, Sangamon County, Illinois.

I do further certify that the ordinance attached hereto is a full, true, and exact copy of Ordinance No. $\underline{03-02}$, adopted by the President and Board of Trustees of said Village on January $\underline{14}$, 2003, said Ordinance being entitled:

AN ORDINANCE ANNEXING CERTAIN LAND TO THE VILLAGE OF CHATHAM, ILLINOIS

I do further certify that prior to the making of this certificate, the said Ordinance was spread at length upon the permanent records of said Village, where it now appears and remains.

IN WITNESS WHEREOF, I have hereunto set my hand and affixed the official seal of said Village this $\underline{14}$ day of $\underline{JHNUAR9}$, 2003.

at hhm

Víllage Clerk

今会会会

GERMANN MINOR SUBDIVISION

02/03/2003 02:08PM

2003R06041

SANGAMON COUNTY ILLINOIS

\$69.00 ¢

PATTY

MARY ANN LAMM SANGAMON COUNTY RECORDER

STATE OF ILLINOIS))ss COUNTY OF SANGAMON)

i A

I, Janice C. Germann, owner of the land shown on the attached plat, entitled GERMANN MINOR SUBDIVISION, do hereby certify and state that I have caused said plat to be made and that it is a true and correct plat as laid off into lots by John W. Garrison, Jr., Illinois Professional Land Surveyor No. 1564.

Dated this 13 day of OCINUCINY, A.D., 2003.

Janine C. Germann Owner

STATE OF ILLINOIS)) SS. COUNTY OF SANGAMON)

I, <u>here</u>, a Notary Public in and for Sangamon County, DO HEREBY CERTIFY that Janice C. Germann, personally known to me to be the same person whose name is subscribed to the foregoing instrument, appeared before me this day in person and acknowledged that she signed and delivered said instrument as her free and voluntary act for the purposes therein set forth, including the release and waiver of homestead.

Given under my hand and notarial seal this <u>3</u> day of <u>January</u> 2003. <u>Harry Public</u> 2003.

> Village of Watten Clask 116 5-Mulberg Chalten, 74.

RETURN TOJ

ORDINANCE CERTIFICATE

STATE OF ILLINOIS)) SS. COUNTY OF SANGAMON)

I, the undersigned, hereby certify that I am the duly qualified and acting Village Clerk of the Village of Chatham, Sangamon County, Illinois.

I do further certify that the ordinance attached hereto is a full, true, and exact copy of Ordinance No. 03- $\underline{03}$, adopted by the President and Board of Trustees of said Village on the $\underline{14}$ day of $\underline{74NUAR4}$, 2003, entitled:

AN ORDINANCE APPROVING THE PLAT OF SUBDIVISION OF GERMANN MINOR SUBDIVISION

I further certify that prior to the making of this certificate, the Ordinance was spread at length upon the permanent records of the Village, where it now appears and remains.

IN WITNESS WHEREOF, I have hereunto set my hand and affixed the official seal

of the Village this $\underline{14}$ day of $\underline{JhNuary}$, 2003.

lage Clerk



SANGAMON COUNTY COMPLEX 200 SOUTH NINTH STREET - ROOM 101 SPRINGFIELD, ILLINOIS 62701-1629 PHONE: (217) 753-6700 FAX: (217) 753-6672



CERTIFICATE BY THE COUNTY CLERK

STATE OF ILLINOIS)

COUNTY OF SANGAMON

I, JOE AIELLO, County Clerk of Sangamon County, Illinois,

)

do hereby certify that I find no delinquent general taxes or unpaid

current general taxes against the land described as:

index	#29-19.0-400-003	<i>.</i>	•
	Dated at Springfield, Illinois, this	3rd	day of
	February	\land	2003
		Ju	
		Joe Aie	
	Sangan	ion Cou	nty Clerk

DRAINAGE STATEMENT

GERMANN MINOR SUBDIVISION

We the undersigned, respectively, a Registered Professional Engineer and the owner of the land to be subdivided, hereby certify that to the best of our knowledge and belief the drainage of surface waters will not be changed by the construction of such subdivision or any part thereof, or, that if such surface water drainage is changed, adequate provision has been made for collection and diversion of surface waters into public areas or drains which the subdivider has a right to use and such waters will not be deposited on property of adjoining land owners in such concentrations as may cause damage to adjoining property because of the construction of the subdivision.


Charles a Amiett

Charles W. Smith Registered Professional Engineer No. 62-28182

1/10/2003 Date

Japlice C. Germann Owner/Subdivider

1-13-03 Date



11/30/2003

SCHOOL DISTRICT CERTIFICATE

GERMANN MINOR SUBDIVISION

I, Janice C. Germann, owner of the land shown on the attached plat, entitled GERMANN MINOR SUBDIVISION, do hereby certify and state to the best of my knowledge and belief that the property is within the Ball-Chatham School District.

Dated this 13 day of <u>Sanuary</u>, A.D., 2003. Janice C. Germann Owner

STATE OF ILLINOIS)) SS. COUNTY OF SANGAMON)

I, <u>KAREN</u> <u>R</u> <u>POFF</u>, a Notary Public in and for Sangamon County, DO HEREBY CERTIFY that Janice C. Germann is personally known to me to be the same person whose name is subscribed to the foregoing instrument.

Given under my hand and notarial seal this <u>13</u> day of <u>Centre (1)</u> 2003.

Notary Public

OFFICIAL SEAL KAREN R. POFF NOTARY PUBLIC, STATE OF ILLINOIS MY COMMISSION EXPIRES 4-4-2005

0368690.001

12/30/2002CCGkrp

EXHIBIT B TO ORDINANCE ANNEXING CERTAIN LAND TO THE VILLAGE OF CHATHAM, ILLINOIS

GERMANN MINOR SUBDIVISION

PARCEL 1

PART OF THE EAST HALF OF THE S.E. QUARTER OF SECTION 19, TOWNSHIP 14 NORTH, RANGE 5 WEST OF THE THIRD PRINCIPAL MERIDIAN, SANGAMON COUNTY, ILLINOIS, BEING DESCRIBED AS FOLLOWS: COMMENCING AT AN IRON PIN AT THE SOUTHWEST CORNER OF THE EAST HALF OF THE SOUTHEAST QUARTER OF SECTION 19; THEI NORTH 51.00 FEET TO AN IRON PIN AT THE POINT OF BEGINNING; THENCE NORTH 272.25 FEET TO AN IRON PIN AT THE POINT OF BEGINNING; THENCE NORTH 272.25 FEET TO AN IRON PIN; THENCE SOUTH 89 DEGREES 51 MINUTES 30 SECONDS EAST 160.00 FEET TO AN IRON PIN; THENCE SOUTH 272.25 FEET TO AN IRON PIN; THENCE NORTH 89 DEGREES 51 MINUTES 30 SECONDS WEST 160.00 FEET TO T POINT OF BEGINNING, CONTAINING 1.00 ACRES, MORE OR LESS.

PARCEL 2

663.29

I

3

0.00'21"

S

មា

PART OF THE EAST HALF OF THE S.E. QUARTER OF SECTION 19, TOWNSHIP 14 NORTH, RANGE 5 WEST OF THE THIRD PRINCIPAL MERIDIAN, SANGAMON COUNTY, ILLINOIS, BEING DESCRIBED AS FOLLOWS: COMMENCING AT AN IRON PIN AT THE SOUTHWEST CORNER OF THE EAST HALF OF THE SOUTHEAST QUARTER OF SECTION 19; THEI NORTH 323.25 FEET TO AN IRON PIN AT THE POINT OF BEGINNING; THENCE NORTH 339.55 FEET TO AN IRON PIN; THENCE SOUTH 89 DEGREES 56 MINUTES 31 SECONDS EAST 331.69 FEET TO AN IRON PIN; THENCE SOUTH 663.29 FEET TO AN IRON PIN; THENCE NORTH 89 DEGREES 51 MINUTES 30 SECONDS WEST 171.63 FEET TO A IRON PIN; THENCE NORTH 272.25 FEET TO AN IRON PIN; THENCE NORTH 89 DEGREES 51 MINUTES 30 SECONDS WEST 171.63 FEET TO A IRON PIN; THENCE NORTH 272.25 FEET TO AN IRON PIN; THENCE NORTH 89 DEGREES 51 MINUTES 30 SECONDS WEST 171.63 FEET TO A IRON PIN; THENCE NORTH 272.25 FEET TO AN IRON PIN; THENCE NORTH 89 DEGREES 51 MINUTES 30 SECOND WEST 160.00 FEET TO THE POINT OF BEGINNING, CONTAINING 3.66 ACRES, MORE OR LESS.

RIGHT-OF-WAY DEDICATION

PART OF THE EAST HALF OF THE S.E. QUARTER OF SECTION 19, TOWNSHIP 14 NORTH, RANGE 5 WEST OF THE THIRD PRINCIPAL MERIDIAN, SANGAMON COUNTY, ILLINOIS, BEING DESCRIBED AS FOLLOWS: BEGINNING AT AN IF PIN AT THE SOUTHWEST CORNER OF THE EAST HALF OF THE SOUTHEAST QUARTER OF SECTION 19; THENCE NORTH 51.00 FEET TO AN IRON PIN; THENCE SOUTH 89 DEGREES 51 MINUTES 30 SECONDS EAST 331.63 FEE AN IRON PIN; THENCE SOUTH 51.00 FEET; THENCE NORTH 89 DEGREES 51 MINUTES 30 SECONDS WEST 331.6. FEET TO THE POINT OF BEGINNING, CONTAINING 0.39 ACRES, MORE OR LESS.

I, THE UNDERSIGNED, JANICE C. GERMANN, OWNER OF THE REAL ESTATE SHOWN AND DESCRIBED ON THIS PLAT OF SURVEY, DO HEREBY CONVEY IN FEE SIMPLE THE RIGHT-OF-WAY PARCEL SHOWN, TO THE VILLAGE OF CHATHAM HIGHWAY DEPARTMENT.

GIVEN UNDER MY HAND AND SEAL THIS DAY OF ANLICIY

1, ______KCCM_K. ICHAL, A NOTAMY PUBLIC IN AND FOR THE COUNTY OF SANGAMON, DO HEREBY CERTIFY THAT JANICE C. GERMANN, KNOWN TO ME TO BE THE SAME PERSON WHOSE NAME IS SUBSCRIBED TO THE FOREGOING INSTRUMENT, APPEARED BEFORE ME THIS DAY IN PERSON AND ACKNOWLEDGED THAT SHE SIGNED, SEALED AND DELIVERED SAID INSTRUMENT AS HER FREE AND VOLUNTARY ACT.

GIVEN UNDER MY HAND AND WATABEAL SEAL THIS ____ anua DAY OF KAREN R. POFF NOTARY PUBLIC, STATE OF ILLINOIS NØTARY PUBLIC MY COMMISSION EXPIRES 4-4-2005

I JOHN W. GARRISON, JR., PROFESSIONAL LAND SURVEYOR NO. 1564, RESIDING IN SANGAMON COUNTY, ILLINOIS, DO HEREBY CERTIFY THAT THE ACCOMPANYING PLAT CORRECTLY REPRESENTS A SURVEY MADE UNDER MY DIRECT SUPERVISION. I FURTHER CERTIFY THAT SAID PLAT CORRECTLY SETS FORTH ALL PUBLIC STREETS, LOTS AND THEIR NUMBERS AND PRECISE DIMENSIONS, TOGETHER WITH THE BEARINGS AND EXTERIOF BOUNDARIES OF SAID SUBDIVISION, AND THE NAMES WITH COURSE AND EXTENT OF ALL SAID PUBLIC STREETS

John W. Garrison, Jr. Professional Land Surveyor ANK 001451 1055 Glenway Drive Glenarm, IL 62536 (217) 483-7560

PROFESSIONAL LAND SURVEYOR NO. 1564

TION: 11/30/2002

NOVEMBER 14, 200 DATE